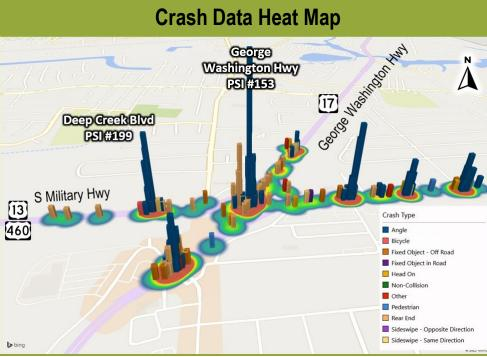
Phase 1 Executive Summary

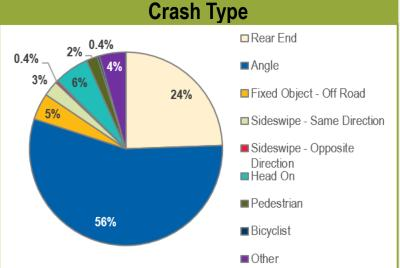
2

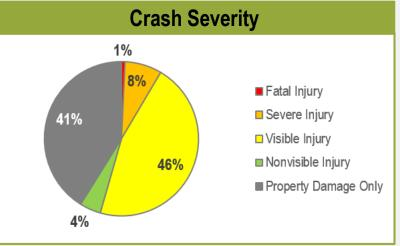
Operational and Safety Needs

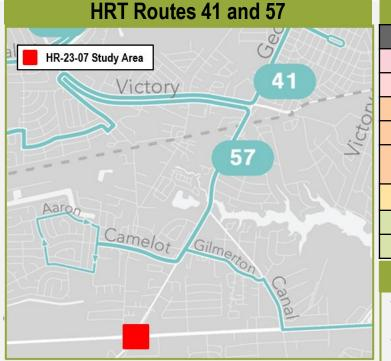
- Heavy congestion at the intersection of S Military Highway and George Washington Highway occurs during the AM and PM peak periods
- Fifty-one crashes involving a left turning vehicle occurred at the intersection of S Military Highway and George Washington Highway between 2015 and 2022
 - Over 50% of the crashes involved vehicles making a westbound left turn
 - The left-turn signal heads were upgraded from doghouse signals to flashing yellow arrow signals in late 2022
- Five pedestrian crashes and two bicycle crashes occurred between 2015-2022 and resulted in one pedestrian fatality and one bicycle fatality
- During field observations conducted in June, 2023, eastbound queues at S Military Highway and George Washington Highway extended beyond Yadkin Road during the PM peak period (~1,000 feet)





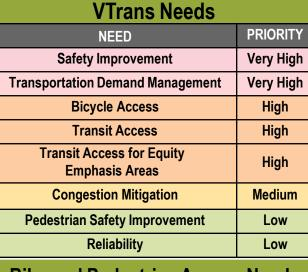






Transit and TDM Needs

- Lack of transit access south of existing HRT Routes 41 and 57
- HRT is not planning on extending service south of towards
 S Military Highway and George Washington Highway
- Potential for Park and Ride lot because of proximity to adjacent I-64 interchanges



Bike and Pedestrian Access Needs

- High bike access priority along S Military Highway and George Washington Highway
- No bike and pedestrian facilities within study area, except a Shared Use Path along S Military Highway in southwest quadrant
- US 17 widening project will include bicycle and pedestrian facilities at the intersection of S Military Highway and George Washington Highway
- S Military Highway and George Washington Highway are in the top 5% of VDOT PSAP priority corridors

Proposed Solutions To Evaluate in Phase 2



Operations Improvements

- Dual Left Turns
- Partial Displaced Left-Turn

Safety Improvements

- 1 Protected Left Turns
- 2 Bowtie
- Quadrant
- 4 Partial Median U-Turn

Pedestrian and Bicycle Improvements:

Shared-Use Path to connect to pedestrian and bicycle improvements included in the US 17 widening project

Transit Improvements

1 Opportunity for Park and Ride



